	Minuwangoda Education Zone Second Term Test - 2018						
	Geography	Grade 07	Time : 02 hours				
		<u>Part I</u>					
*	Underline the most suitable answer.						
1.	The length of equatorial diameter is ab	pout,					
	i. 12757km	iii.	12714 km				
	ii. 4500 million km	iv.	39943 km				
2.	The area of surface of earth is about	millior	n km				
	i. 65610 ii. 510) iii.	12757 iv. 550				
3.	Sahara desert is located in,						
	i. Continent of Asia	iii.	Continent of South America				
	ii. Continent of Africa	iv.	Continent of Antartica				
4.	The absolute location (Specific location	on) of Sri Lanka,					
	i. Between 5.55 - 9.55 nothern latit	tudes and 79.42 - 81.53 e	eastern longitudes.				
	ii. Between 5.55 - 9.51 nothern latit	tudes and 79.42 - 81.55 e	eastern longitudes.				
	iii. Between 5.54 - 9.51 nothern latit	tudes and 79.42 - 81.52 e	eastrn longitudes.				
	iv. Between 5.55 - 9.52 nothern latitudes and 79.42 - 81.54 eastern longitudes.						
5.	What is the sea which is not located in Pacific ocean.						
	i. Sea of Japan	iii.	Kotths sea				
	ii. Sea of China	iv.	North sea				
*	Fill in the blanks using correct word	ls.					
6.	The length between two points Dondra	a and Pedro is about					
	510)						
7.	The area above 300m called	(Cent	tral hills / Coastal plain / Intermediate				
	plain)						
8.	rain receiv	ves to Sri Lanka during N	May, June and July. (North east monsoor				
	/ South west monsoon / Cyclones)						
9.	is the Source of	uth Asian country with li	ife expectancy about 75.1 at 2012				
	(Maldives / Buthan / Sri Lanka)						
10.	is not e	effected to develop educa	ation in Sri Lanka. (Increase the literacy				
	develop good attitudes / develop life e	xpectancy)					
	_						

kalvi.lk

✤ Mark (✓) or (X) in given cages.

11.	Colombo the commercial capital and Sri Jayawardanapura Kotte the administrative capital in Sri			
	Lanka are located in wet zone.	()	
12.	Kandy plateau is located to the south of Knuckles mountaion.	()	
13.	Landscape of wet zone changes very often due to heavy rains, floods and landstides.	()	
14.	"Balana gap" is located in Colombo - Kandy main road.	()	
15.	Katunayaka, Koggala, Biyagama are free trade zones extablished in wet zone.	()	

• Fill in the blanks using correct words.

- 16. Polonnaruwa is a city located in zone.
- 17. The annual average temperature is about $\dots C^0$
- 18. Destroy the due to break of coralreef and removing sands form coast.
- 19. Territorial sea limit extends up to nautical miles.
- 20. The shallow coastal feature that mixes fresh water with marine water is called

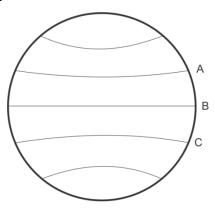
<u>Part II</u>

Time : 1¹/₂ hours

- Question No 1 is compulsory. ducation
- ✤ Answer only 05 questions with first one.
- 1. Study the following landscape and answer the following questions.



- i. What is the landscape indicated by the picture. (2 marks)
- ii. Write 02 other landscape features seen in this landscape.
- iii. Write 02 human activities that harm to this landscape.
- iv. Mark 03 attractive palces on the given Sri Lanka map where this landscape can be seen.(3 marks)
- 2. Name the latitudes indicated by A, B and C



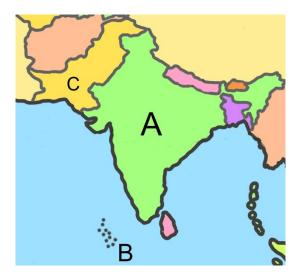
	i.	Explain rotation of earth.	(2 marks)
	ii.	Explain revolution of earth.	(2 marks)
	iii.	"Earth is not a mathematical globe" explain this statement.	(5 marks)
		Education	
3.	i.	Name the relief zones of Sri Lanka.	(3 marks)
	ii.	(a) Name 03 ways of receiving rains to Sri Lanka.	(2 marks)
		(b) What is the way of receiving rains to north and eastern parts of the country?	(2 marks)
	iii.	"Cultural heritages are divided in to 2 parts". Name them and explain one of them.	
4.	i.	Write 03 towns located in hill country.	(3 marks)
	ii.	Name 04 mountain ranges located in hill country.	(4 marks)
	iii.	Explain 02 reasons that caused to have a well developed tourism in hill country.	(5 marks)
5.	i.	Name two industrial states and a free trade zone established in wet zone.	(3 marks)
	ii.	Write 04 cities in wet zone important as industrial and service centers.	(4 marks)
	iii.	Name 03 environmental problems occurred due to human activities and list out 04 harmful	
		effects of such problems.	(5 marks)

kalvi.lk

(4 marks)

(3 marks)

(3 marks)



- i. Name the South Asian countries indicated by A, B and C. (3 marks)
- ii. Name 04 criteria of measuring social and economic development in South Asia. (4 marks)
- iii. "Sri Lanka is a developing country. But there is a high social development in Sri Lanka than other South Asian countries".

Explain two factors that caused to create a good social development in Sri Lanka. (5 marks)

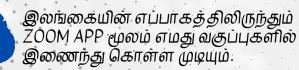


4

ONLINE CLASSES - 2025 WEW ADMISSIONS 20 தவணை வகுப்புகள்

தரம் 6 முதல் O/L வரை

அனைத்து பாடங்களும் ஒரே கல்வி நிறுவனத்தின் கீழ் ...







075 287 1457