	පළාත් අධසාපන දෙපාර්තමේන්තුව - උතුරු මැද மாகாணக் கல்வித் திணைக்களம் - வட மத்திய மாச DEPARTMENT OF EDUCATION – NORTH CENTRAL PROV ශුණිය 7 7 Geography	காணம்
පාසලේ නම :		
ł	ඇතුළත්වීමේ අංකය :	Time : 2 hrs

Part I

- Answer all the questions.
- Select correct answers from the brackets and fill in the blanks.
- 01. Sri Lanka is separated from India by a narrow strip of sea known as the strait (Malakka/ Palk/ Bering)
- 03. Education is the largest ocean, among all the oceans (pacific/ Indian/ Atlantic)
- 04.is a country located in the South America. (United States of America/ Brazil/ Norway)
 - If the following statements correct put $(\sqrt{)}$ or wrong put (\times) in the brackets.
- 05. Showing the location of a country with reference to longitudes and latitudes is called the specific location. (.....)
 06. The total area of the earth is 510km² (.....)
 07. Bays, Points, lagoons are physical features in the intermediate zone. (.....)
 08. Sinharaja forest is a manmade cultural heritage (.....)

• Match A with B appropriately

A

09. Island in the Indian Ocean

- 10. Rain that occurs through the year
- 11. A main relief zone in Sri Lanka
- 12. The periodical winds blowing into the country from the directions of South West and North East.

- В
- a. convectional
- b. central hills
- c. Monsoonal wind

dnct

d. Madagascar

• Fill in the blanks using accurate answer

- 13. The literacy rate in Sri Lanka is 92%. It is second only to among the other South Asian countries.
- 14. The scene of could be seen in land areas of 200m above sea level. Education
- 15. 71% of the surface of the Earth is covered by
- 16. The ownership of a limit of 12 nautical miles of the coastal states are known as

• Underline the correct answer

İ.

iii.

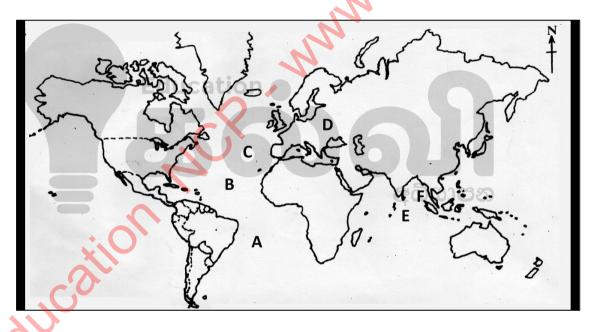
- 17. The pass located between Mathale- Kandy road is,
 - Balana pass ii. Balakaduwa pass
 - iii. Ella pass iv. Ginigath hena pass
- 18. Not a prominent feature that can be seen in the dry zone 18.
 - i. Heavy Rainfalls ii. High evaporation
 - iii. High temperature iv. Severe drought
- 19. Respectively earth takes time for rotation and revolution are,
 - i. 23 hrs, 365 days ii. 24 hrs, 365 days
 - 24 hrs, 367 days iv. 24 hrs, 366 days

- 20. Sri Lanka is located in,
 - i. Between tropic of Capricorn and Antarctic circle
 - ii. Between equator and tropic of Capricorn
 - iii. Between equator and tropic of cancer
 - iv. Between tropic of cancer and Antarctic circle

(2x20=40)

Part II

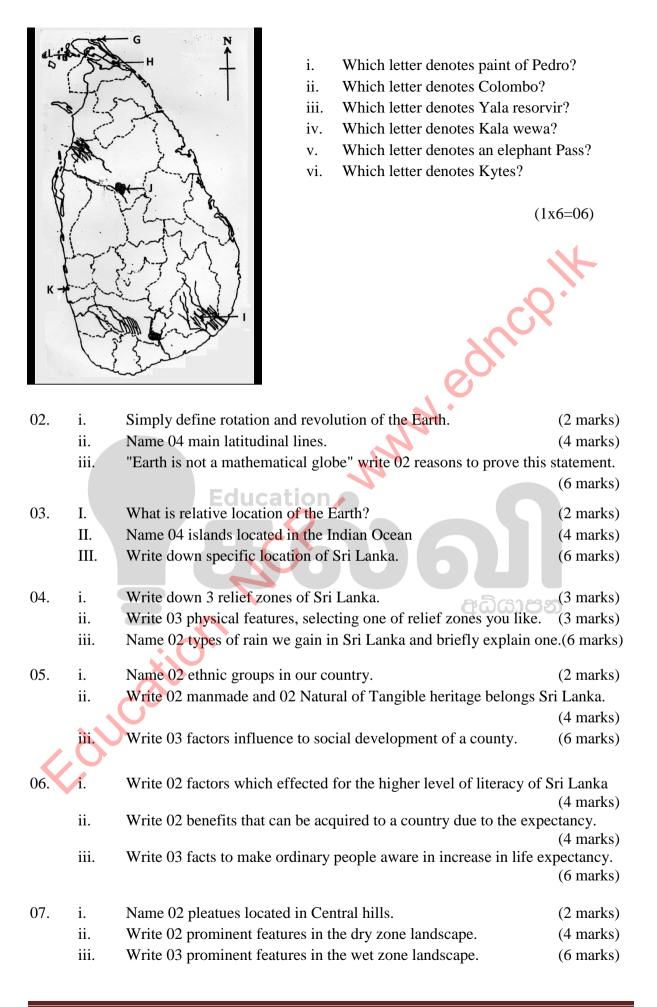
- First question is compulsory
- Including question no 01 answer all five questions.
- 01. Answer question no 01 using a world map and the Sri Lankan Map.



- What letter denotes Atlantic Ocean?
- ii. What letter denotes Mediterranean Sea?
- iii. What letter denotes Sumatra?
- iv. What letter denotes Brazil?
- v. What letter denotes Europe continent?
- vi. What letter denotes Palk strait?

(1x6=06)

kalvi.lk

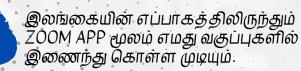


Grade 7 - Geography I, II

ONLINE CLASSES - 2025 WEW ADMISSIONS 20 தவனை வகுப்புகள்

தரம் 6 முதல் O/L வரை

அனைத்து பாடங்களும் ஒரே கல்வி நிறுவனத்தின் கீழ் ...







075 287 1457