සියලු ම හිමිකම් ඇව්රිණි]

முழுப் பதிப்புரிமையுடை.யது]

All Rights Reserved]

languno olera damon econo	තමේන්තුව - කොළඹ අධාහපන කලාපය බස්නාහිර පළාත් අධාහපන දෙපාර්තමේන්තුව - කොළඹ අධාහපන කලාපය බස්	
மேல் மாகாணக் கல்வித் திணைக்	_{යෙන} <mark>බස්නාහිර පළාත් අධනපන දෙපාර්තමේන්තුව - කොළඹ අධ</mark>	නාපන කලාපය - கொழுப்பு கல்வி வலபம் மேல் மாகால
Western Provincial Education Dep	^{aarti} மேல் மாகாணக் கல்வித் திணைக்களம் - கொழும்பு க	கல்வி வலயம் Department – Colombo Ed
බස්නාහිර පළාත් අධානපන දෙපාර්ත	ාමේ	ාතමේන්තුව - කොළඹ අධ්තපන දෙපාර්තමේ
மேல் மாகாணக் கல்வித் திணைக்	Mactorn Drowincial Education Department - Colombo Educational களம் - கொழும்பு கல்வி வலயம் மேல் மாகாணக் கல்வித் தினைக்களம் - கொழும்பு கல்வி வலயம் மேல் மாக	
Western Provincial Education Dor	ခြင္ ဥဘ ဥ၁၀ ၾကထိ စိ – 21 partment – Colombo Educational Zone Western Provincial Education Department – Colombo Educational Zone W	017
administ mound accounts		
INERIAL OCTO COND ANYON ACOID	න්මෙන්ත්ත - පොස්ඹ අපහසන ග්රැස්ත් (2000) රූපින් සිංහා සිංහා සිංහා සිංහා කිරීමට දේශක්ෂින්ත් - මේන්ස්ම අපහසන ග්රාසය හසුව	නාහිර පළාජ අධ්නාජන දෙපාරිතමේන්තුව - කොළඹ අධනාපන දෙපාරිතම
NEWRO OBID ANYON COIC	லைக்கும் - வைக்க கரமகக கலை இரண்டிருந்து ஆன்னணும் இது குறுக்கு கருக்கு கருக்க கருக்கு கருக்கு கருக்கு கருக்கு க கருக்கு கருக்கு	නාකුර ස හියරාදුගින් න පෙසාරහමෙනුන්ති - පොස්ඹ ස්ෆූනයන පෙසාරහමෙ
READER CENT AMPLEA ACOUR	9999005 - ®™¥∰ 479259 ₪(4 58)}0001 [] 1 450 9-8190,0001 41595 [] 4)4∰ 479259 ຫ(627 542	නාන්ර ප හුුුරු ඇමූ ත අ ත දෙපාරිතමේන්තුව - කොළඹ අධනපන දෙපාරිතම
הבסומה בצומ לחייבא פלכוור		
nganan olan damoa econo	Second Term Evaluation -	
		2017
7 ලේණිය	Second Term Evaluation -	
7 ශේණිය	Second Term Evaluation - භූගෝල විදාහව I හා IIපතුය	<u>2017</u> පැය දෙකයි
	Second Term Evaluation - භූගෝල විදාහව I හා IIපතුය	2017
7 ශේණිය	Second Term Evaluation -	<u>2017</u> පැය දෙකයි
7 எத்கிය தரம் 7	Second Term Evaluation - භූගෝල විදාහව I හා IIපතුය	2017 <i>சேசே சேசுவி</i> இரண்டு மணித்தியாலங்கள்
7 ශේණිය	<u>Second Term</u> Evaluation - ஒலிரு திரலாப் I லா II சூல புவியியல் வினாத்தாள்-1-11	2017 පැය දෙකයි
7 எத்கிය தரம் 7	Second Term Evaluation - භූගෝල විදාහව I හා IIපතුය	2017 <i>சேசே சேவே</i> இரண்டு மணித்தியாலங்கள்
7 எத்கிය தரம் 7	Second Term Evaluation - ஒலிரு திரலாற I லா II கே புவியியல் வினாத்தாள்-1-11 Geography Paper I & II	2017 <i>சேசே சேவே</i> இரண்டு மணித்தியாலங்கள்

- Answer all the questions on this paper itself in accordance with the instructions given for each question.
- Use only a pen to answer the questions.

For the questions 01 – 05, underline the correct or the most appropriate answer out of the four answers.

- 1) What is the only planet that consists of air and water with a congenial environment for living beings?
 - 1. Jupiter2. Mercury3. Earth4. Mars
- 2) What is the time taken by the Earth to revolve around the Sun?
 - 1. 365 days
 2. 364 days
 3. 367 days
 4. 369 days
- The line drawn horizontally from the West to East on the geographical globe at an angle of 23.5° North is
 - 1. Equator 2. Tropic of Cancer 3. Tropic of Capricorn 4. Arctic Circle
- 4) The smallest continent of the Earth is

1. Africa 2. South America 3. Australia 4. Europe

- 5) The longitudinal location of Sri Lanka is
 - 1. East longitudes 79° 82°
 - 2. East longitude $80^{\circ} 83^{\circ}$
 - 3. West longitudes 79° 82°
 - 4. West longitude 80° 83°

For the questions 06 – 10, fill in the blanks with suitable words.

kalvi.lk

- 6) Sri Lanka is separated from India by a narrow strip of sea known as the
- 7) Presenting the location of a country using latitudes and longitudes is known as
- 8) The length of Sri Lanka from Point Pedro to Dondra Head is
- 9) According to the International convention of the sea, all coastal countries were granted the ownership of their sea boundary limiting to nautical miles.
- 10) There are main relief zones in Sri Lanka.

For the questions from 11 – 15, read each statement and mark ' $\sqrt{}$ ' if it is correct and mark 'X' if it is wrong.

11) The surface area of the Earth is 512 million km^2 .		
12) The width of Sri Lanka from Colombo to Sangamankanda Point is 224 km.		
13) The bird sanctuary at Chundikulam is located in the dry zone.		
14) Sri Lanka is located approximately between 5° -10° Northern latitude.		
15) The mangrove vegetation is a prominent feature that can be seen along the		
coastal belt of Sri Lanka.	()

Questions 16 – 20, select the answer from the box given below.

Education

smaller, temperate, 96%, larger, 92%, tropical, identity, country, landmass

අධයාපන

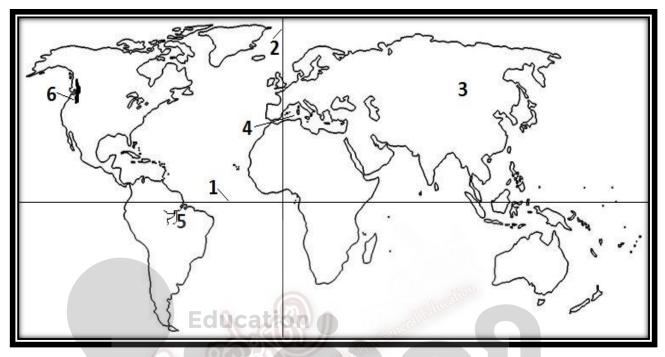
- 16) The Earth is not a mathematical sphere because its equatorial circumference is than the polar circumference.
- 17) Continent is a large surrounded by water.
- 18) The Literacy rate in Sri Lanka is
- 19) The indigenous people of Sri Lanka too have a special social
- 20) Sri Lanka is located in the zone.

(40 marks)

Part II

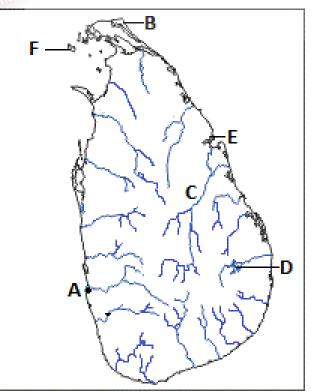
- The question number 1 Part A and B, is a compulsory question.
- Answer other four questions.
- The total number of questions to be answered is five.

(1) (A) Study the Map of the World provided below and name 1 - 6 in your answer script.



(6 marks)

(B) Study the Map of Sri Lanka given below and answer to the questions 7 – 12 in your answer script.
(6 marks)



(7) The city marked as 'A'				
(8) The point indicated as 'B'				
(9) Name the longest river that marked as 'C'				
(10) What is the ocean indicated as 'D'?				
(11) Name the natural harbour denoted as 'E'				
(12) What is the island marked as 'F' located close to the Jaffna Peninsula?				
	(6 marks)			
(2) i) Name the 3 types of rainfall Sri Lanka receives?	(3 marks)			
ii) When do we experience conventional rain in Sri Lanka? (Name the 4 mont	. ,			
receive the rain)	(4 marks)			
iii) "According to the factors such as rainfall, temperature and the attitude there	. ,			
	e can be seen			
a vast difference in the vegetation cover in various regions of Sri Lanka."	(5 - 1)			
State five examples to prove the above statement.	(5 marks)			
Education				
(3) i) The Communities in the Sri Lankan Society have their own social identities. Mention three				
examples of such social identities. (3 ma	rks)			
ii) State two examples each for the following.				
tangible man – made feature				
tangible natural features අධියාප	(4 marks)			
iii) Briefly explain what are intangible heritages by providing four examples.	(5 marks)			
(4) i) Name three mountain ranges in the Central Hill Region.	(3 marks)			
ii) Name two plateaus and two water falls in the Central Hill Region.	(4 marks)			
iii) State five kinds of human activities that are associated with the hill country	landscape.			
,	(5 marks)			
	(e mans)			
(5) i) Mention three physical features that can be seen in the dry zone.	(3 marks)			
ii) Name four tanks that are located in the dry zone.	(4 marks)			
iii) Location of various religious centres which are frequently visited by people is a significant				

feature of the landscape of dry zone. Explain with two examples.

(5 marks)

- (6) i) Diversity of agricultural land use can be seen in the wet zone. Provide as example each for agricultural land use types stated below.
 - a) The coastal region
 - b) The river valleys
 - c) Mountain slopes
 - ii) Name the following
 - a) A free trade zone in wet zone
 - b) An industrial colony in wet zone
 - c) The capital city of Sri Lanka
 - d) The commercial capital of Sri Lanka

(4 marks)

(4 marks)

අධ්යාපන

(3 marks)

iii) Existence of regions which were subjected to mass movement due to human activities that damage the environment is a special feature in wet zone. Mention two problems occurred due to the above feature and write three actions that could be taken to minimize it.

(5 marks)

- (7) i) State three striking features of the landscape associated with the Jaffna peninsula and surrounding islands. Education (3 marks)
 - ii) Name four attractive coastal areas in Sri Lanka
 - iii) There are occasions where coastal landscape has been damaged due to some human activities.State two such activities and write a brief description on them. (5 marks)

Only for Muslim Schools

- (8) i) Some national heritages in Sri Lanka have been accepted as world heritages due to their uniqueness. These world heritages can be categorized as man-made and natural heritages. Mention three examples for man-made world heritages. (3 marks)
 - ii) Name two natural heritages in Sri Lanka. (4 marks)
 - iii) The indigenous people living in various parts of Sri Lanka has a special Social identity.Write a brief description on them by providing five important factors.

(5 marks)

(3 marks)

- (9) i) Name three South Asian Countries.
 - ii) The data below are obtained by Sri Lanka. The data states the social development of South Asian Countries.

Year 2010	- Literacy rate	- 92%
Year 2010	- Birth rate	- 18%
Year 2010	- Death rate	- 14%
Year 2012	- Life expectancy	- 75%

- Although Sri Lanka is a developing country, it has acquired a higher level in the field of Social development. Mention four factors that have contributed towards the above mentioned achievement.
- iii) State two actions that were taken by the government of Sri Lanka to attain a higher level of literacy and write a brief description on them.

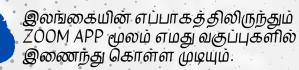
(5 marks)

(4 marks)

ONLINE CLASSES - 2025 WEW ADMISSIONS 20 தவணை வகுப்புகள்

தரம் 6 முதல் O/L வரை

அனைத்து பாடங்களும் ஒரே கல்வி நிறுவனத்தின் கீழ் ...







075 287 1457